CARBON SOLUTIONS

The Webinar Will Begin Shortly





Location, Location, CO₂ Removal: A Data-Driven Approach to DAC Siting

Bjorn "BJ" Brooks Jonathan Ogland-Hand

Carbon Solutions Webinar Series: NECTAR

April 24, 2024









By definition, a net-zero emission target includes carbon dioxide removal (CDR) Otherwise, it would be a zero-emission target



1. Accelerate the pace of reaching net-zero

between now and whenever we hit net-zero



1. Accelerate the pace of reaching net-zero

between now and whenever we hit net-zero

2. Offset emissions from "hard to decarbonize" sectors/processes after we hit net-zero, if we move fast enough



1. Accelerate the pace of reaching net-zero

between now and whenever we hit net-zero

2. Offset emissions from "hard to decarbonize" sectors/processes after we hit net-zero, if we move fast enough

3. Remove past emissions so we can "hit" warming targets after we hit net-zero, if we don't move fast enough



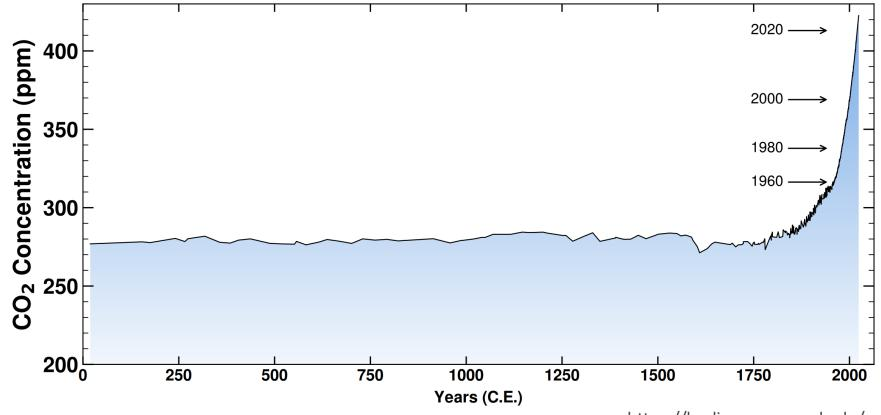
IPCC 2022 Mitigation of Climate Change Report:

Global GHG emissions are projected to peak *before 2025* in pathways that limit warming to 1.5 C and 2 C



IPCC 2022 Mitigation of Climate Change Report:

Global GHG emissions are projected to peak *before 2025* in pathways that limit warming to 1.5 C and 2 C



https://keelingcurve.ucsd.edu/



"Direct air capture (DAC) is removing CO₂ from the air using machines built for that purpose"

-LLNL 2020 Getting to Neutral Report



https://www.reuters.com/sustainability/climate-energy/ climate-tech-company-heirloom-opens-us-commercialcarbon-capture-plant-2023-11-09/



https://climeworks.com/press-release/climeworks-launches-orca





Short Answer: zero to hundreds of MtCO₂

For reference, DOE "DAC Hubs" funding will contribute funding towards 4 MtCO₂/yr



Short Answer: zero to hundreds of MtCO₂

For reference, DOE "DAC Hubs" funding will contribute funding towards 4 MtCO₂/yr

Longer Answer

LCRI Net Zero America

- Maximum in "High Fuel Cost" scenario: 134 MtCO₂ in 2050
 - In this scenario, bioenergy feedstock is limited. In other scenarios, no DAC is deployed because traditional CCS is cheaper and ample bioenergy for renewable fuels and BECCS

IPCC Sixth Assessment Report (AR6)

Maximum across all models and scenarios: 464 MtCO₂ in 2050

Princeton Net Zero America

- Maximum in "E-" scenario: 720 MtCO₂ in 2050
 - In this scenario, less electrification of transportation and no new land converted to biomass production.



Where Should DAC Be Deployed?



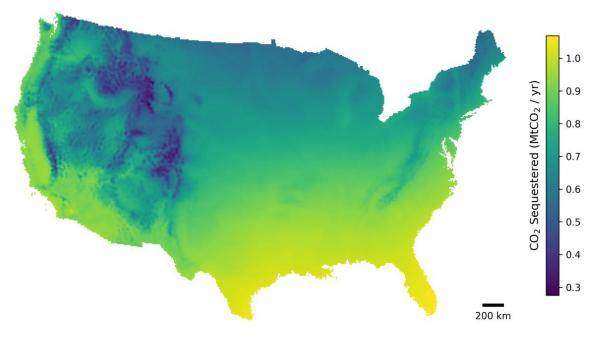


1. How will the performance change due to weather?

Magnitude and variability



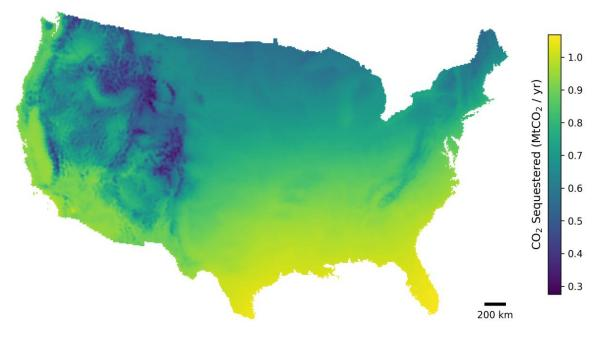
Liquid-Solvent ("High-Temperature") DAC



Brooks et al (2024). The Performance of Solvent-based Direct Air Capture Across Geospatial and Temporal Climate Regimes

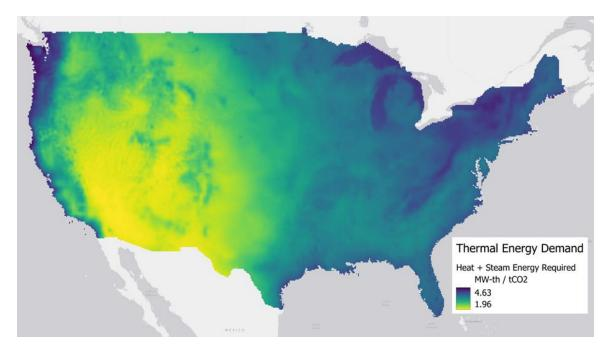


Liquid-Solvent ("High-Temperature") DAC



Brooks et al (2024). The Performance of Solvent-based Direct Air Capture Across Geospatial and Temporal Climate Regimes

Solid-Sorbent ("Low-Temperature") DAC



Ogland-Hand et al (2024). *Meeting Net-Zero America Direct Air Capture Targets with Sedimentary Basin Geothermal Heat While Considering Environmental Justice*



1. How will the performance change due to weather? Magnitude and variability

> 2. How will DAC be powered? Electrical *and* thermal energy

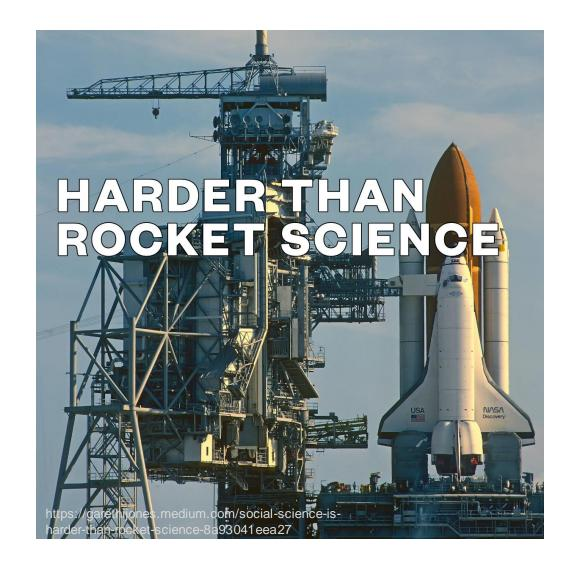
3. Where will the captured CO_2 be stored? Should the CO_2 be transported?

4. Where will DAC provide the most community benefits? Energy system disproportionally affects disadvantaged communities

5. Many other considerations

Water use, business model, land ownership, ...





Negative CO₂ Emission Transition Roadmap (NECTAR)





"Taking it from rocket science to routine"



Data-driven approach to DAC Siting

• Quantify geospatial tradeoffs

Development funded by DOE's SBIR program

- Phase I: Feb 2022 Feb 2023
- Phase II: April 2023 April 2025



"Taking it from rocket science to routine"



Data-driven approach to DAC Siting

• Quantify geospatial tradeoffs

Development funded by DOE's SBIR program

- Phase I: Feb 2022 Feb 2023
- Phase II: April 2023 April 2025

Three case studies

- NGO
- CO₂ storage developer
- DAC developer



"Taking it from rocket science to routine"

Case Study 1

Client/Customer: Nongovernmental Organization (NGO)

Carbon Solutions Engagement: Consultant

Task: Investigate if the United States can achieve energy transition targets using geothermal heat to deploy DAC in, or outside of, disadvantaged communities?



CARBON SOLUTIONS LLC

Case Study 1: NGO

Scientific Foundation

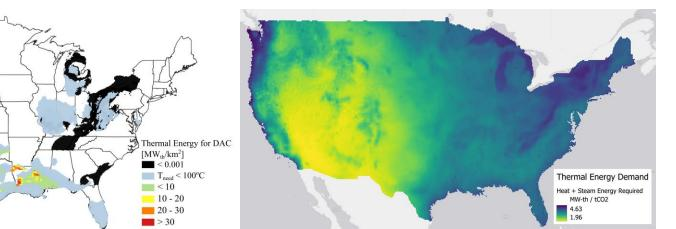
- Conference Paper (Stanford Geothermal Workshop)
- Process-level modeling of sedimentary basin geothermal heat across the United States
- Solid-sorbent ("Lowtemperature") DAC system with 20-year average of highresolution weather data

1,500 km

- Energy category of Climate and Economic Justice Screening Tool used to define disadvantaged communities
 - Are at or above 90th percentile of energy cost OR or PM2.5 in the air
 - Are above 65th percentile for low income









Case Study 1: NGO

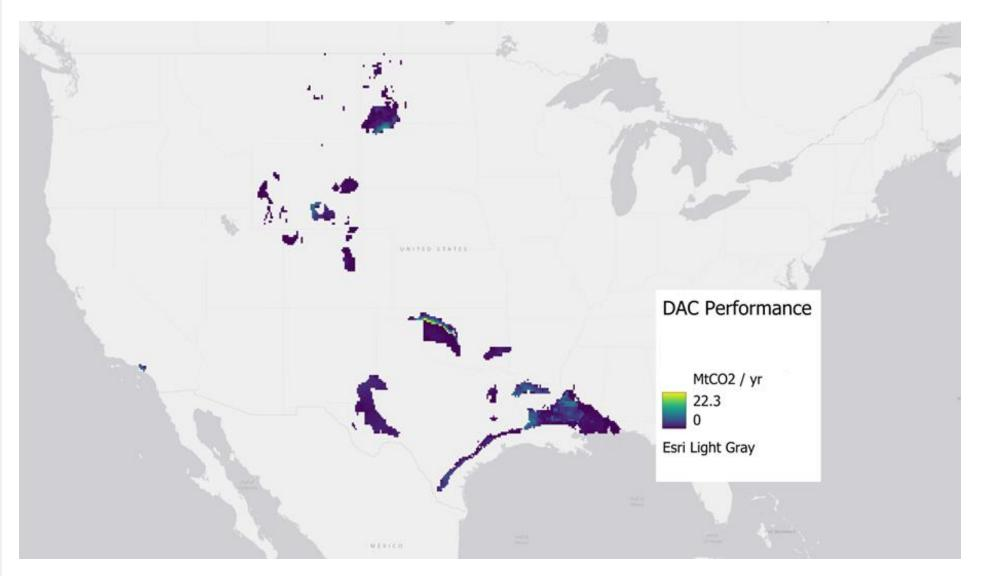


Best locations

- High quantity of geothermal heat
- Persistent weather favoring lower thermal energy demand
- Oklahoma and South Dakota better than Louisiana and Mississippi

Worst locations

 Near-zero potential due to near-zero heat



Ogland-Hand et al (2024). Meeting Net-Zero America Direct Air Capture Targets with Sedimentary Basin Geothermal Heat While Considering Environmental Justice

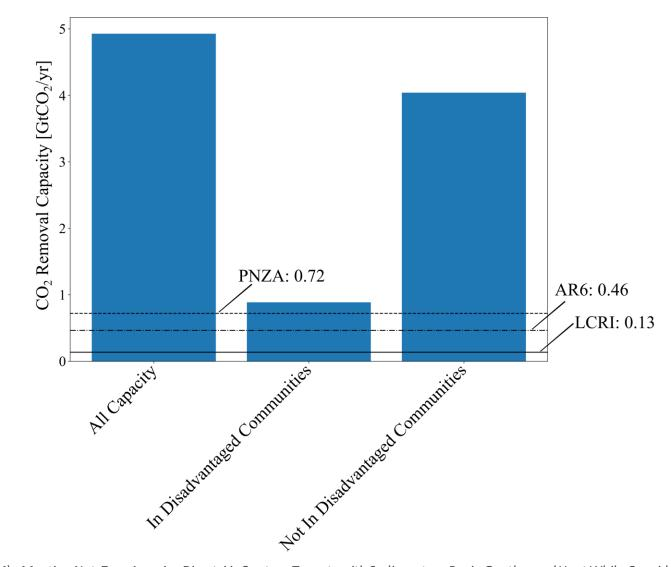
Case Study 1: NGO

Total: 4.9 GtCO₂/yr

 Order of magnitude more than needed to hit energy transition goals

Environmental Justice

 Sufficient capacity to hit goals, regardless of it occurs within or outside of disadvantaged communities



Ogland-Hand et al (2024). Meeting Net-Zero America Direct Air Capture Targets with Sedimentary Basin Geothermal Heat While Considering Environmental Justice



Case Study 2

Client/Customer: CO₂ Storage Developer, down-selecting sites to develop

Carbon Solutions Engagement: Consultant

Tasks

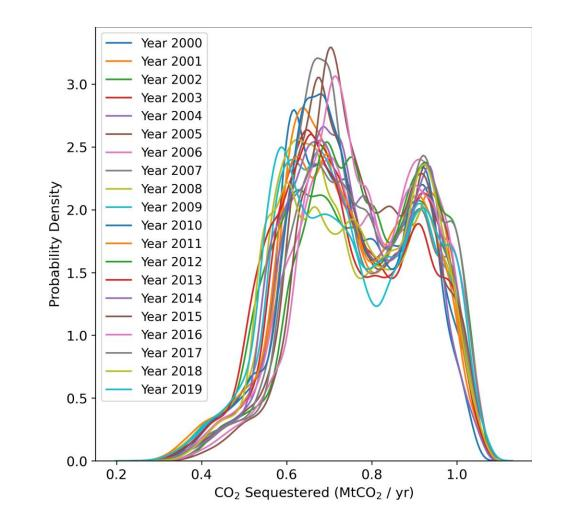
- **High-temperature DAC:** Considering developing in LA vs Burbank, which location has better weather?
- Low-temperature DAC: Considering developing a CO₂ storage site in the Midwest: 1) What CO₂ emitters are in the area? 2) How do the energy requirements for low-temperature DAC change as a function of weather?





Scientific Foundation

- Peer-reviewed paper (*Frontiers in Climate*)
- Process-level modeling of a 1 MtCO₂/yr liquid solvent DAC system
- Used 20 years of highresolution reanalysis weather data



Brooks et al (2024). The Performance of Solvent-based Direct Air Capture Across Geospatial and Temporal Climate Regimes

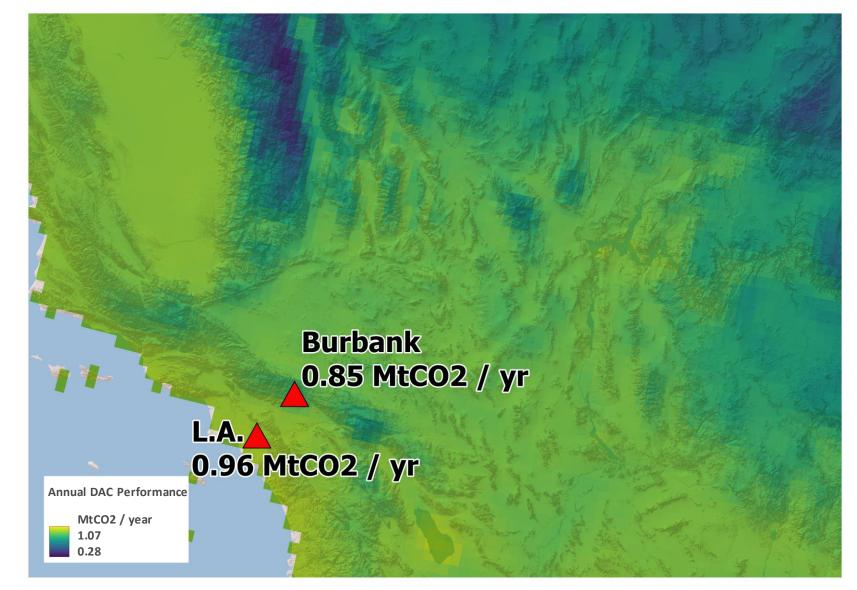


Impact of weather

 Difference between Burbank and L.A. is on average 110,000 tCO₂/yr

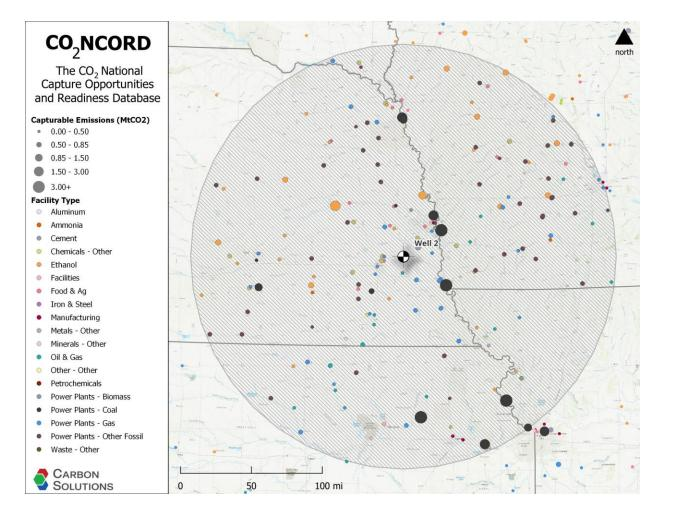
Revenue

- Under 45Q, each tonne sequestered is worth \$180
- 110,000 tCO₂/yr equates to ~\$20M/yr difference



Brooks et al (2024). The Performance of Solvent-based Direct Air Capture Across Geospatial and Temporal Climate Regimes

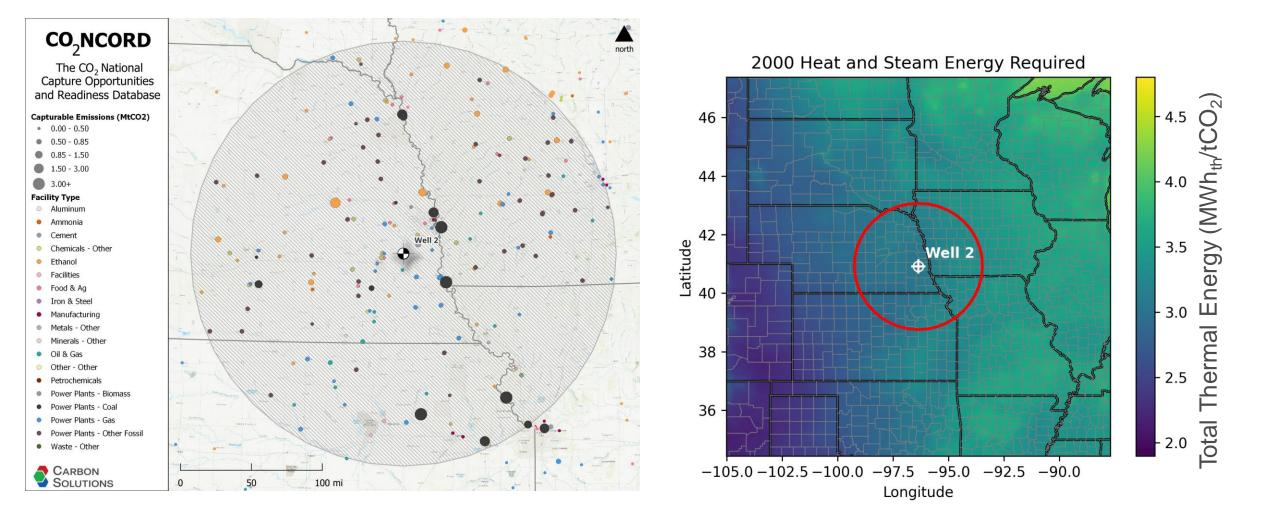




Project SiMBa CarbonSAFE with Avalon

Case Study 2: CO₂ Storage Developer | Low-temperature DAC





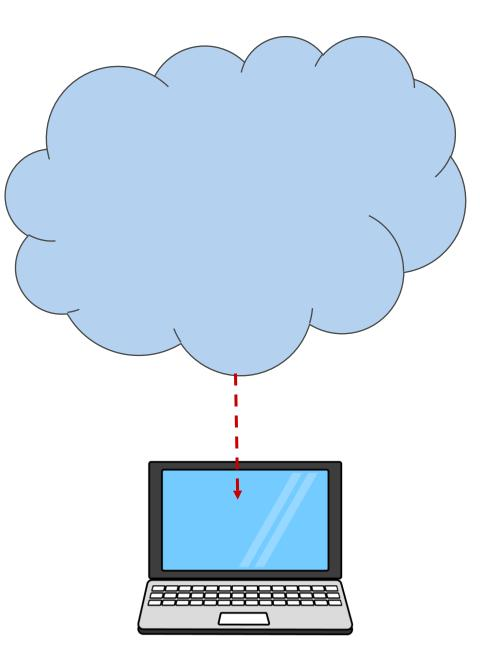
Project SiMBa CarbonSAFE with Avalon

Case Study 3

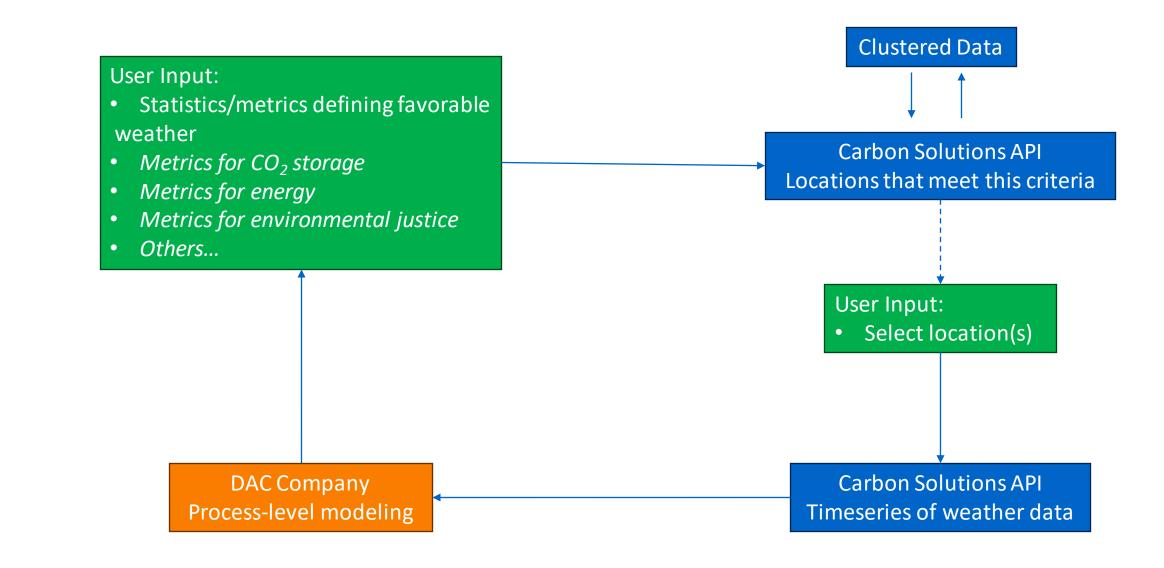
Client/Customer: DAC Developer, optimizing their proprietary design

Carbon Solutions Engagement: Software-as-a-Service (SaaS)

Tasks: What regions of the US are representative of the weather our DAC system needs?

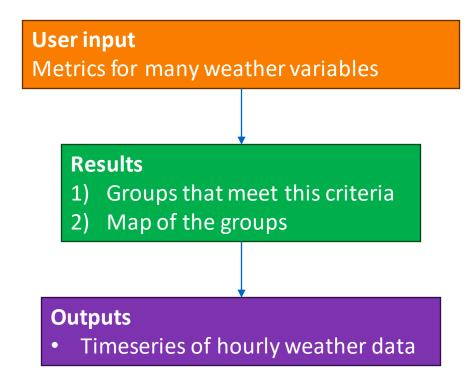








Overall Framework





Overall Framework

User input Metrics for many weather variables

Results

- 1) Groups that meet this criteria
- 2) Map of the groups

Outputs

• Timeseries of hourly weather data

Simple Example Demonstration For This Webinar one weather variable (air temperature) and two metrics of that variable

User input

- Range in mean annual temperature [C]
- Annual temperature variability [C]

Results

- 1) Clusters that meet this criteria
- 2) Map of cluster locations

Outputs

Timeseries of hourly weather data

Case Study 3: DAC Company



Query the DB		
	### Global variables •••	
	### Poll the user for parameters ●●●	
Enter t	Enter the MIN threshold for temperature_2m_C_Savg: [↑↓ for history. Search history with c]	
	### Visualize the selected data •••	
	### Print the results to screen ●●●	

Take Aways

Deploying DAC is "harder than rocket science"

• Many inter-related geospatial factors

Our solution is NECTAR

- Data-driven approach for balancing geospatial tradeoffs
- Consulting (currently available)
- SaaS (coming soon!)





DOE Award DE-SC0022486

Take Aways

Deploying DAC is "harder than rocket science"

• Many inter-related geospatial factors

Our solution is NECTAR

- Data-driven approach for balancing geospatial tradeoffs
- Consulting (currently available)
- SaaS (coming soon!)

Example Case Studies

- NGO doing policy analysis (consultants)
- CO₂ storage developers down-selecting sites (consultants)
- DAC developers optimizing their process designs (SaaS)





DOE Award DE-SC0022486

Take Aways

Deploying DAC is "harder than rocket science"

• Many inter-related geospatial factors

Our solution is NECTAR

- Data-driven approach for balancing geospatial tradeoffs
- Consulting (currently available)
- SaaS (coming soon!)

Example Case Studies

- NGO doing policy analysis (consultants)
- CO₂ storage developers down-selecting sites (consultants)
- DAC developers optimizing their process designs (SaaS)

We're just getting started

- Geospatial considerations: energy, water requirements, CO₂ storage
- Analyses: risk assessments, hub prospecting, spatial representativeness
- Capabilities: user-friendly front end, APIs





DOE Award DE-SC0022486

CARBON SOLUTIONS

Thank you!

NECTAR: The Negative CO₂ Emission Transition Roadmap

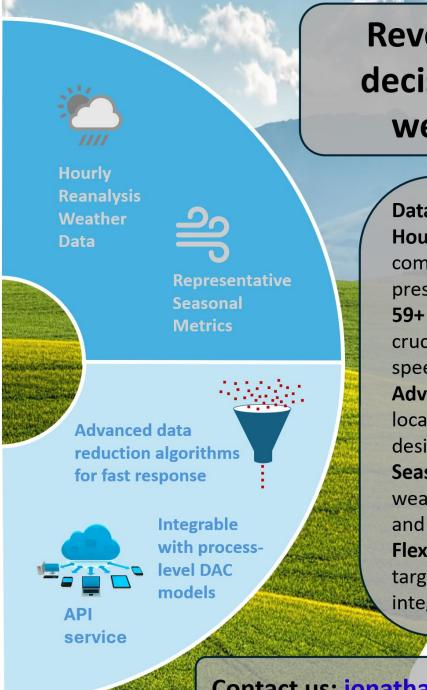
Innovative DAC siting platform that empowers users to make informed decisions and balance geospatial tradeoffs

Optimize DAC Siting: identify ideal locations with the best weather for CO_2 productivity, energy consumption, cost, etc.

Enhance Design & Modeling: integrate weather data into your DAC modeling processes for robust and climate-resilient designs.

Foundational Decision-Making: gain valuable insights into weather volatility and representativeness to maximize long-term project performance.

CARBON, SOLUTIONS



Revolutionize your DAC siting decisions with comprehensive weather data and analysis

Data-driven Weather Intelligence

Hourly, 10 km reanalysis data: Access a comprehensive 70-year weather dataset (1950-present) with high spatial resolution.

59+ available weather parameters: Gain insights into crucial factors like temperature, humidity, wind speed, and more.

Advanced location matching: Identify multiple locations with weather conditions similar to your desired location.

Seasonality & volatility analysis: Understand annual weather patterns, potential weather fluctuations, and extreme events at different locations.

Flexible data access: Download specific data for targeted locations or utilize our API for seamless integration into your workflows.

Contact us: jonathan.ogland-hand@carbonsolutionsllc.com